

Lake Links Trail/South Shore Boulevard









What have we done so far?

- 2017-2018 Trail Study
 - Results inconclusive- further study recommended
- 2019 Study to begin soon after the first of the year




2017-2018 Study Options

- Restripe Existing Road as One-Way Road with Trail
 - \$700,000 (requires no property acquisition)
- One-Way Option, with Trail but without Full Reconstruction
 - \$1.3 million (requires no property acquisition)
- One-Way/Two-Way Combination- Requires Partial Reconstruction
 - \$6.7 million (requires some property acquisition)
- Two-Way, with Trail, Full Reconstruction
 - \$7.2 million to \$10 Million (requires significant property acquisition)



2017-2018 Study Options



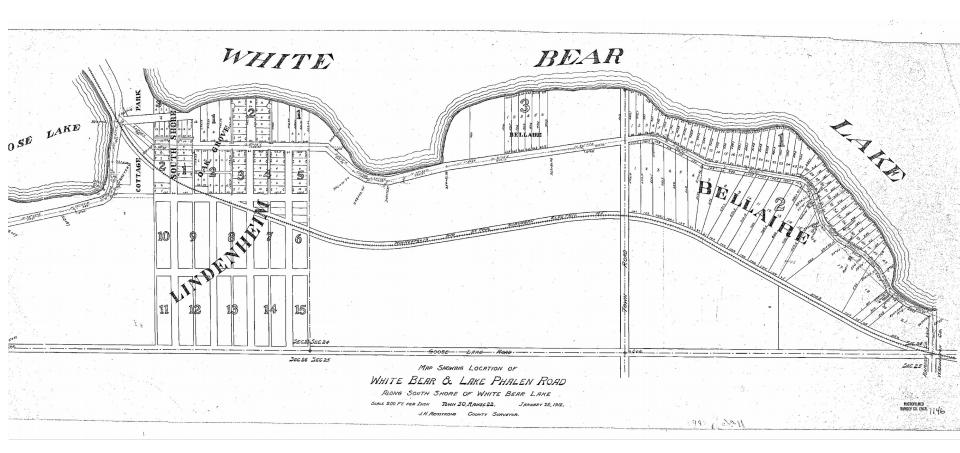


What is the County doing now?

- A location survey to determine where the road right of way is.
- Survey is being done in accordance with Minnesota Statute 160.14, "Marking Boundaries of Highways".
- Surveyors are using road opening orders, historic maps, existing property corners, and road geometrics to define right of way.
- Approximately 150 property corners have been located so far and are in close conformance with the mapped road and legal descriptions.
- If there are no objections to the survey, a final determination of right of way will follow in one year.

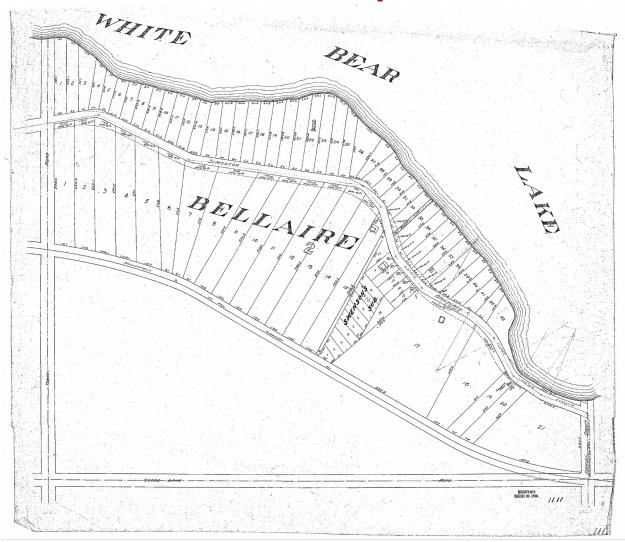


1912 Map





1916 Map





What are we doing next?

- A follow-up study to determine the next steps.
- Open houses will gather information and opinions on what we should do.
- White Bear Lake has proposed rebuilding the trail between Highway 61 and South Shore Boulevard in 2019, as a joint City/County project, led by the City.
- A separate road jurisdiction study will be done concurrently with the Lake Links Trail/South Shore Boulevard study.



Questions?

Joe Lux Senior Transportation Planner 651-266-7114 joseph.lux@co.ramsey.mn.us